

2022 – 2023 QAP Need for More Affordable Housing Options Methodology

2022 RFP/2023 HTC: Page 1

2021 RFP/2022 HTC: Page 8

2022 RFP/2023 HTC – Data Updated April 2022

Communities with a need for more affordable housing options either have a low share of affordable rental¹ housing compared to all housing options in a community² <u>OR</u> a large share of renters are cost burdened by their rent³ (30% or more of household income spent on rent).

Communities are geographically defined by census tracts in the Metropolitan Area, as defined in the QAP, and Greater Minnesota – Urbanized Areas⁴ (these include Duluth, East Grand Forks, La Crescent, Mankato, Moorhead, Rochester, and Saint Cloud). For Greater Minnesota – Reservations and Rural/Small Urban Areas⁵, communities are geographically defined by reservation boundaries or place (city).

Projects located in communities are eligible for these points if:

Tier 1 Tracts or Cities, and Reservations (10 points): those in the 80th percentile or higher in the highest share of cost burdened renters **OR** in the lowest share of affordable rental housing relative to the community type. Tribal Reservations and communities are also considered Tier 1 for having a need for more affordable housing options.

Tier 2 Tracts or Cities (8 points): those in the $50 - 79^{th}$ percentile in the highest share of cost burdened renters <u>OR</u> in the lowest share of affordable rental housing relative to the community type.

To acknowledge differences in community types, percentiles were created by comparing census tracts within each community type.

This document includes maps of the census tracts that meet the two tiers of Need for More Affordable Housing Options for the Metropolitan Area, as defined in the QAP, and Greater Minnesota – Urbanized Areas. For Greater Minnesota – Reservations and Rural/Small Urban Areas a map and table of eligible places are provided. Applicants can map project locations and determine Need for More Affordable Options points through the Community Profiles interactive map at <u>www.mnhousing.gov/profiles</u>.

If additional areas become eligible applying the same criteria highlighted above using 2014-2018 CHAS data or 2016-2020 ACS data, Minnesota Housing will add them to the maps; no areas will be

¹ Affordable at or below 50% Area Median Income (AMI).

² Analysis based on data from the HUD Comprehensive Housing Affordability Strategy (CHAS) data; 2013-2017 and 2014-2018; <u>https://www.huduser.gov/portal/datasets/cp.html</u>.

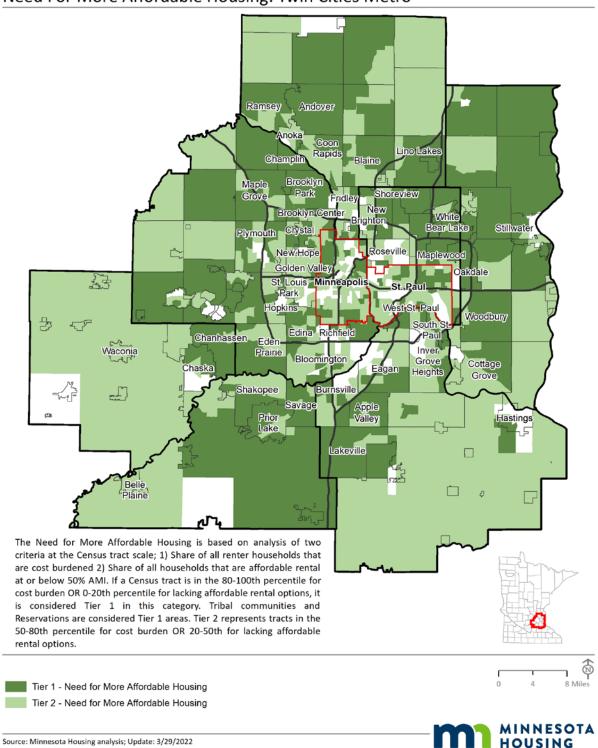
³ Analysis based on data from the American Community Survey (ACS) 2015 – 2019 and 2016-2020; data.census.gov.

⁴ Defined by the U.S. Census as places/urban areas with populations greater than 50,000.

⁵ Communities with 500 or more households were used as a minimum threshold. In urban places with populations less than 50,000.

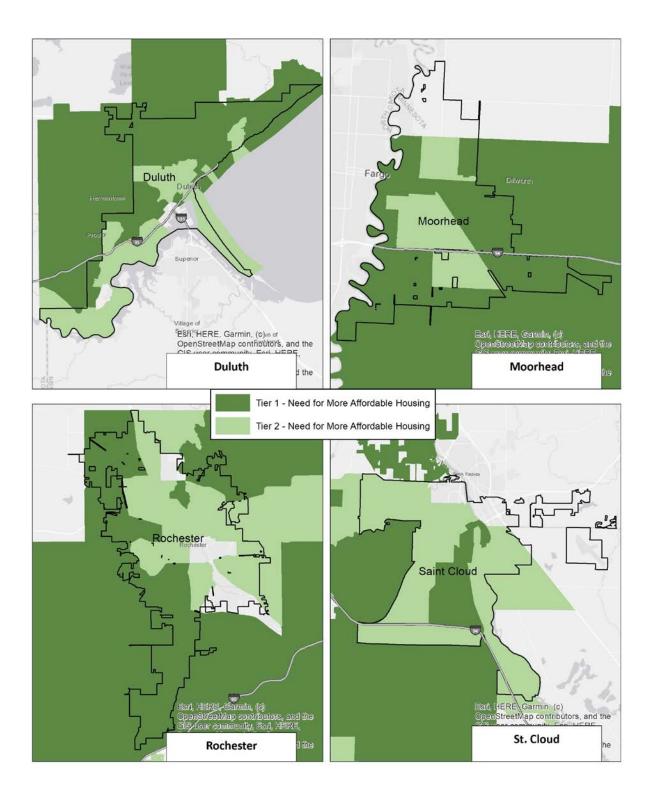
subtracted from the maps with the update. Refer to the <u>2022-2023 QAP Data Methodology table</u> for more information on how data updates may impact point eligibility under this category.

Twin Cities 7-County Metropolitan Area

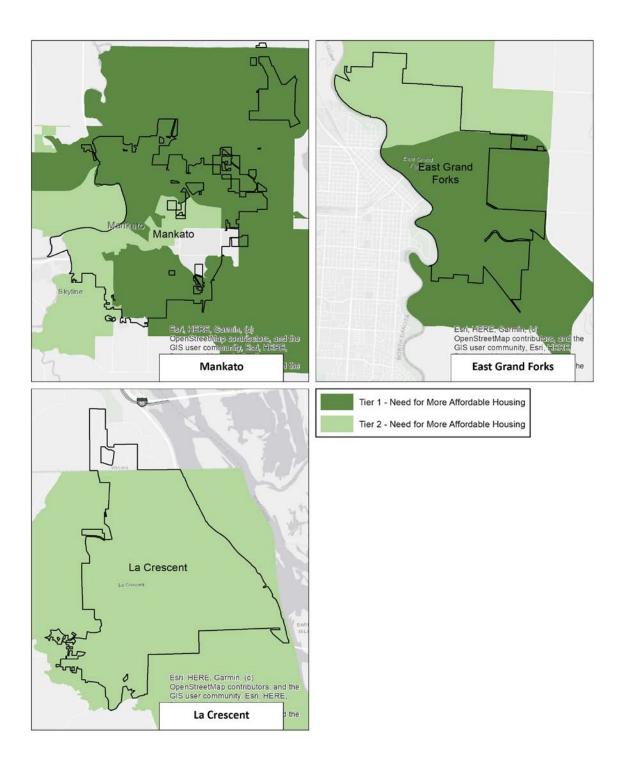


Need For More Affordable Housing: Twin Cities Metro

Greater Minnesota - Urbanized Areas



Greater Minnesota - Urbanized Areas continued

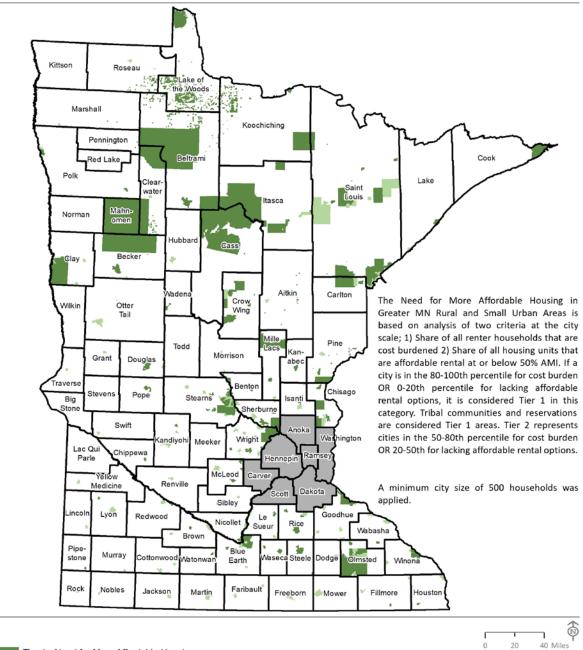


2022-2023 QAP Need for More Affordable Housing Options Methodology

Greater Minnesota – Rural and Small Urban Areas

Place	Tier		Place	Tier		Place	Tier		Place	Tier	
Adrian	2		Ely	1	*	Minneota	1		St. Charles	2	Ι
Aitkin	2	*	Esko	1		Montgomery	1		St. Joseph	1	T
Albany	2		Eveleth	2	*	Monticello	2		St. Michael	1	
Albert Lea	2	П	Eyota	2	П	Montrose	1		St. Peter	2	Т
Albertville	1		Fairmont	2	П	Mora	1		Stacy	1	Γ
Alexandria	1		Faribault	1		Morris	1		Starbuck	2	Т
Annandale	2	П	Fergus Falls	2	П	Mountain Iron	1		Stewartville	2	T
Appleton	2	*	Foley	1		Mountain Lake	2		Two Harbors	2	T
Arlington	2	П	Fosston	1		Nashwauk	2		Tyler	2	T
Aurora	2	П	Frazee	2	*	New London	1		Virginia	1	T
Austin	2	Π	Fulda	2	П	New Prague	2		Wabasha	2	Т
Avon	1		Gilbert	2	T	New Ulm	2		Wadena	1	t
Babbitt	2	П	Glencoe	1		Nisswa	1		Waite Park	1	ŀ
Bagley	2	П	Glenwood	1	*	North Branch	1		Warren	2	Т
Barnesville	2	П	Goodview	2	П	North Mankato	2		Waseca	1	T
Baxter	1		Grand Rapids	1	\square	Northfield	2	Π	Waterville	2	t
Becker	2		Granite Falls	1		Olivia	2	*	Waverly	1	t
Bemidii	1		Hanover	1	\square	Oronoco	1		Wells	2	t
Big Lake	1		Harmony	1	*	Osakis	2		Wheaton	2	t
Blooming Prairie	1		Hawley	2		Otsego	1		Willmar	2	t
Blue Earth	2		Hermantown	1		Owatonna	1	*	Windom	2	$^{+}$
Braham	2	+	Hibbing	2		Park Rapids	2	*	Winona	1	t
Brainerd	1		Hinckley	2	*	Pequot Lakes	2		Winsted	1	1
Breckenridge	1		Howard Lake	2	*	Pine City	1		Winthrop	2	t
Breezy Point	1		Hoyt Lakes	1		Pine Island	2		Wyoming	1	+
Buffalo	2		Hutchinson	2		Plainview	1		Zimmerman	1	+
Buhl	1	*	International Falls	1		Princeton	2		Zumbrota	2	t
Byron	1		Isanti	2		Proctor	1	*	Zumbrota	2	+
Cambridge	1		Jackson	2	+	Red Lake Falls	1		* NEW Commu	aity addag	4
Canby	2		Janesville	1		Red Wing	1		with data upda	•	
Cannon Falls	2	+	Kasson	2		Redwood Falls	2	*	it is a Tier 1 con		
Chisago City	2	+		1	+	Rice	1		with the update		
Chisholm	2	+	Keewatin	2		Rice Lake	1		with the update	eu uala.	
Clara City	1	*	Kenyon	2	+	Richmond	1				
	2		Lake City	1	*	Rock Creek	1				
Cloquet Cohasset	1		Lake Crystal Lakefield	1	+	Rockford	1				
Conasset	1	+	Lakerield Le Sueur	2	-		1	*			
		+			+	Rockville					
Cold Spring	1	+	Lester Prairie	1		Roseau	2	Н			
Coleraine	1	*	Lewiston	2	*	Royalton	2	Н			
Crosby	1	Ĥ	Lindstrom	1	-	Rush City	1				
Crosslake	1		Little Falls	2	+	Rushford	2	Н			
Delano Detroit Lokas	2	+	Lonsdale	1		Sartell Silver Bay	1				
Detroit Lakes	1		Luverne	2	+	Silver Bay	1				
Dilworth	1	*	Madelia	1		Slayton	2	*			
Dodge Center	2	+	Mahnomen	2	++	Sleepy Eye	1	*			
Dundas	1		Maple Lake	2	+	Spicer	2	4-			
Eagle Lake	1		Mapleton	2	+	Spring Grove	1	*			
Edgerton	1		Marshall	2	\square	Spring Valley	2	Ц			
Elbow Lake	2	\square	Melrose	2	\square	Springfield	2	\square			
Elk River	1		Milaca	1		St. Augusta	1				

Tribal Community/Reservation	Tier	Tribal Community/Reservation	Tier
Bois Forte	1	Prairie Island	1
Fond du Lac	1	Red Lake	1
Grand Portage	1	Shakopee Mdewakanton Sioux	1
Leech Lake	1	Upper Sioux	1
Lower Sioux	1	White Earth	1
Mille Lacs	1		



Need For More Affordable Housing: Reservations and Greater MN Rural/Small Urban Areas

Tier 1 - Need for More Affordable Housing Tier 2 - Need for More Affordable Housing

Source: Minnesota Housing; Updated: 3/29/2022



2021 RFP/2022 HTC – Data updated March 2021

Communities with a need for more affordable housing options either have a low share of affordable rental⁶ housing compared to all housing options in a community⁷ <u>OR</u> a large share of renters are cost burdened by their rent⁸ (30% or more of household income spent on rent).

Communities are geographically defined by census tracts in the Metropolitan Area, as defined in the QAP, and Greater Minnesota – Urbanized Areas⁹ (these include Duluth, East Grand Forks, La Crescent, Mankato, Moorhead, Rochester, and Saint Cloud). For Greater Minnesota – Reservations and Rural/Small Urban Areas¹⁰, communities are geographically defined by reservation boundaries or place (city).

Projects located in communities are eligible for these points if:

Tier 1 Tracts or Cities, and Reservations (10 points): those in the 80th percentile or higher in the highest share of cost burdened renters **OR** in the lowest share of affordable rental housing relative to the community type. Tribal Reservations and communities are also considered Tier 1 for having a need for more affordable housing options.

Tier 2 Tracts or Cities (8 points): those in the 50 – 79th percentile in the highest share of cost burdened renters <u>OR</u> in the lowest share of affordable rental housing relative to the community type.

To acknowledge differences in community types, percentiles were created by comparing census tracts within each community type.

This document includes maps of the census tracts that meet the two tiers of Need for More Affordable Housing Options for the Metropolitan Area, as defined in the QAP, and Greater Minnesota – Urbanized Areas. For Greater Minnesota – Reservations and Rural/Small Urban Areas a map and table of eligible places are provided. Applicants can map project locations and determine Need for More Affordable Options points through the Community Profiles interactive map at <u>www.mnhousing.gov/profiles</u>.

If additional areas become eligible applying the same criteria highlighted above using 2013-2017 CHAS data or 2015-2019 ACS data, Minnesota Housing will add them to the maps; no areas will be subtracted from the maps with the update. Refer to the <u>2022-2023 QAP Data Methodology table</u> for more information on how data updates may impact point eligibility under this category.

⁶ Affordable at or below 50% Area Median Income (AMI).

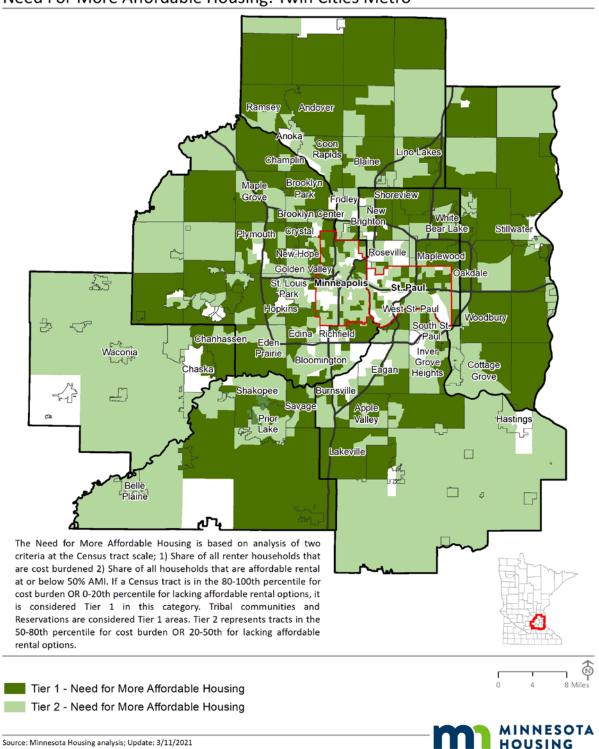
⁷ Analysis based on data from the HUD Comprehensive Housing Affordability Strategy (CHAS) data; 2012-2016 and 2013-2017; https://www.huduser.gov/portal/datasets/cp.html.

⁸ Analysis based on data from the American Community Survey (ACS) 2014 – 2018 and 2015 - 2019; data.census.gov.

⁹ Defined by the U.S. Census as places/urban areas with populations greater than 50,000.

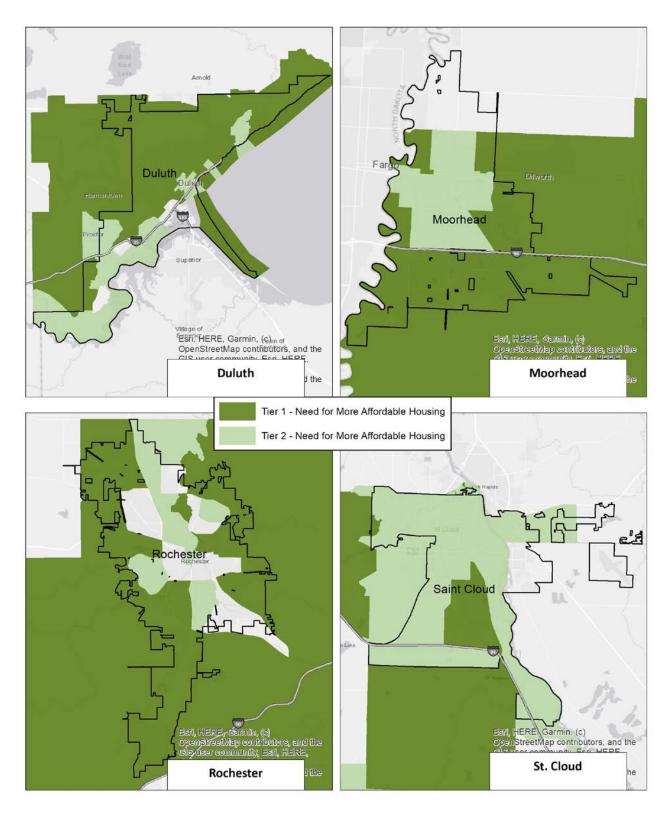
¹⁰ Communities with 500 or more households were used as a minimum threshold. In urban places with populations less than 50,000.

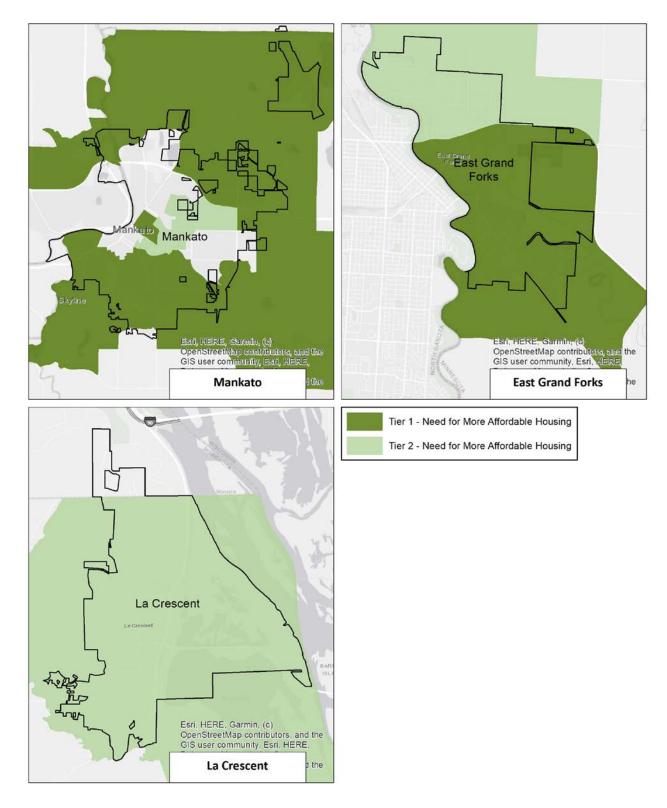
Twin Cities 7-County Metropolitan Area



Need For More Affordable Housing: Twin Cities Metro

Greater Minnesota - Urbanized Areas



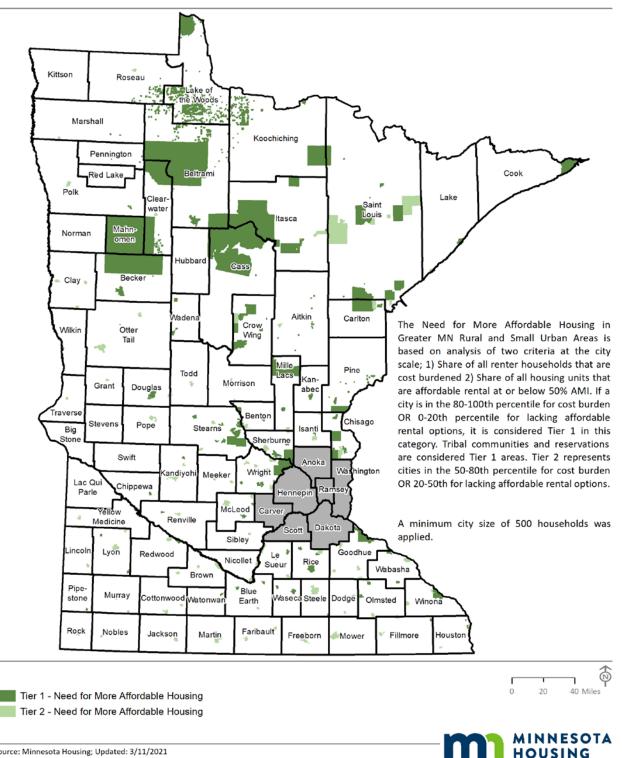


Greater Minnesota - Urbanized Areas continued

Greater Minnesota – Rural and Small Urban Areas

Place	Tier	Place	Tier	Place	Tier	Place	Tier
Adrian	2	Dodge Center	2	Luverne	2	Rockford	1
Aitkin	2	Dundas	1	Madelia	1	Rockville	1
Albany	2	Eagle Lake	1	Mahnomen	2	Roseau	2
Albert Lea	2	Edgerton	1	Maple Lake	2	Royalton	2
Albertville	1	Elbow Lake	2	Mapleton	2	Rush City	1
Alexandria	1	Elk River	1	Marshall	2	Rushford	1
Annandale	2	Esko	1	Melrose	1	Sartell	1
Arlington	2	Eyota	2	Menahga	1	Sauk Rapids	2
Aurora	2	Fairmont	2	Milaca	1	Silver Bay	1
Austin	2	Faribault	1	Minneota	1	Slayton	2
Avon	1	Fergus Falls	2	Montgomery	1		2
Babbitt	2		1	Monticello	2	Sleepy Eye	2
	2	Foley				Spicer	2
Bagley	2	Fosston	1	Montrose	1	Spring Grove	
Barnesville		Fulda	2	Mora	1	Spring Valley	2
Baxter	1	Gilbert		Morris	1	Springfield	_
Becker	2	Glencoe	1	Mountain Iron	1	St. Augusta	1
Bemidji	1	Glenwood	2	Mountain Lake	2	St. Charles	2
Big Lake	1	Goodview	2	Nashwauk	2	St. Joseph	1
Blooming Prairie	1	Grand Rapids	1	New London	1	St. Michael	1
Blue Earth	2	Granite Falls	1	New Prague	2	St. Peter	2
Braham	2	Hanover	1	New Ulm	2	Stacy	1
Brainerd	1	Hawley	2	Nisswa	1	Starbuck	2
Breckenridge	1	Hayfield	2	North Branch	1	Stewartville	2
Breezy Point	1	Hermantown	1	North Mankato	2	Tracy	1
Buffalo	2	Hibbing	2	Northfield	2	Two Harbors	2
Byron	1	Hoyt Lakes	1	Olivia	2	Tyler	2
Cambridge	1	Hutchinson	2	Oronoco	1	Virginia	1
Canby	2	International Falls	1	Osakis	2	Wabasha	2
Cannon Falls	2	Isanti	2	Otsego	1	Wadena	1
Chatfield	2	Jackson	2	Owatonna	2	Waite Park	1
Chisago City	2	Janesville	1	Paynesville	2	Warren	2
Chisholm	2	Kasson	2	Pequot Lakes	2	Waseca	1
Clara City	1	Keewatin	1	Perham	2	Waterville	2
Cloquet	2	Kenyon	2	Pine City	1	Waverly	1
Cohasset	1	Lake City	1	Pine Island	2	Wells	2
Cokato	1	Lake Crystal	1	Plainview	1	Wheaton	2
Cold Spring	1	Lakefield	1	Princeton	2	Willmar	2
Coleraine	1	Le Center	2	Proctor	2	Windom	2
Cottonwood	2	Le Sueur	2	Red Lake Falls	1	Winona	1
Crookston	2	Lester Prairie	1	Red Wing	1	Winsted	2
Crosby	1	Lewiston	2	Redwood Falls	2	Winthrop	2
Crosslake	1	Lindstrom	1	Renville	1	Wyoming	1
Dassel	2	Litchfield	2	Rice	1	Zimmerman	1
Delano	2	Little Falls	2	Rice Lake	1	Zumbrota	2
Detroit Lakes	1	Long Prairie	2	Richmond	1		
Dilworth	2	Lonsdale	1	Rock Creek	1		

Tribal Community/Reservation	Tier	Tribal Community/Reservation	Tier
Bois Forte	1	Prairie Island	1
Fond du Lac	1	Red Lake	1
Grand Portage	1	Shakopee Mdewakanton Sioux	1
Leech Lake	1	Upper Sioux	1
Lower Sioux	1	White Earth	1
Mille Lacs	1		



Need For More Affordable Housing: Reservations and Greater MN **Rural/Small Urban Areas**

Source: Minnesota Housing; Updated: 3/11/2021

2022-2023 QAP Need for More Affordable Housing Options Methodology